

Mariners' Mile Revitalization Master Plan City of Newport Beach

Community Workshop July 25, 2016





Tonight's Agenda







- Introductory Comments, Purpose and Overview of the Planning Process
- Pop Quiz
- Small Group Sessions
- Small Group Reports
- Conclusion and Next Steps



Planning Objectives









- Engage the Community
- Confirm Vision
- Confirm Land Uses & Development Standards
- Explore Appropriateness of Transfer of Development Rights
- Identify Opportunity Properties
- Guide Pedestrian and Streetscape Improvements
- Parking Standards and Management



Our Starting Point







GENERAL PLAN VISION FOR MM

- Enhanced vitality for residents and visitors
- Distinct centers
- Harbor frontage: mix of visitor-serving retail and marine-related businesses, with limited housing and mixed-use
- Inland parcels: pedestrian-oriented mixed-use village
- Streetscape amenities
- Enhanced view corridors



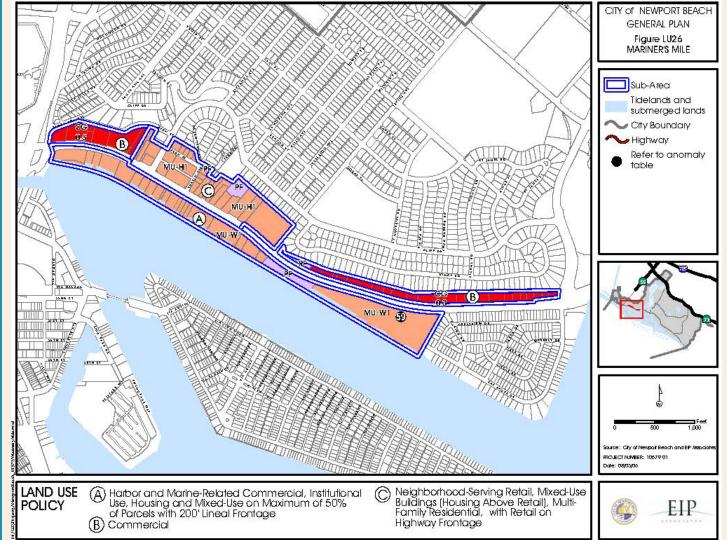
Our Starting Point













Our Starting Point



- Residents and Traveling Public wants Traffic Congestion Relief.
- Bicycling Community wants clear On-Street Bike Lanes.
- Mariner's Mile Business Association wants Area Revitalization



City/Consultant Conducted a Drill Down Capacity Review of Mariners' Mile Segment of PCH

- City contracted with HDR Inc. to review options in more detail to address capacity needs through Mariners' Mile.
- Reviewed 5 Configurations for Mariners' Mile to address current and future Traffic and Mobility.
 - 1) Current Configuration (reference only will not discuss. LOS E&F)
 - 2) Full MPAH Configuration per City Standard (*Min R/W 128'*)
 - 3) Five/Six Lane "Hybrid" Configuration
 - 4) Minimum MPAH Configuration (R/W 112')
 - 5) Minimum MPAH Configuration Alternative

Conclusion of HDR Capacity Review

- HDR's review of the current and future capacity volumes identifies excessive levels of congestion during peak periods.
- General Plan calls for all roads to have a minimum LOS "D" throughout the City, unless otherwise noted.

Note: LOS "E" allowed at the following intersection:

» Dover Drive at Coast Highway

Newp	ort	Blvd.	То	Tustin	Avenue

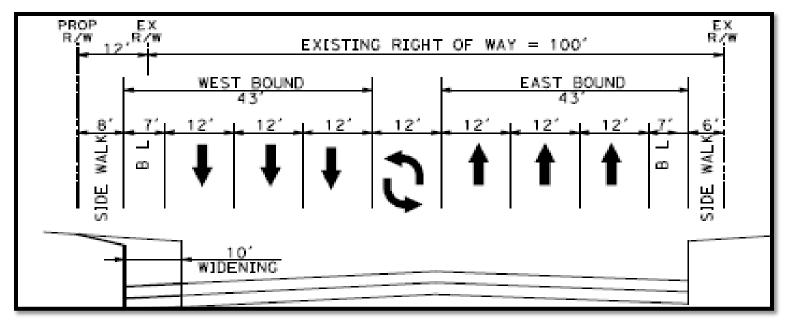
	Curr	ent	Future	
No. of Lanes	ADT	LOS	ADT	LOS
5	48,000	E	57,000	F
6	48,000	D	57,000	F

Tustin Avenue to Dover Drive						
	Curre	ent	Future			
No. of Lanes	ADT	LOS	ADT	LOS		
4	44,000	F	53,000	F		
5	44,000	E	53,000	F		
6	44,000	С	53,000	E		

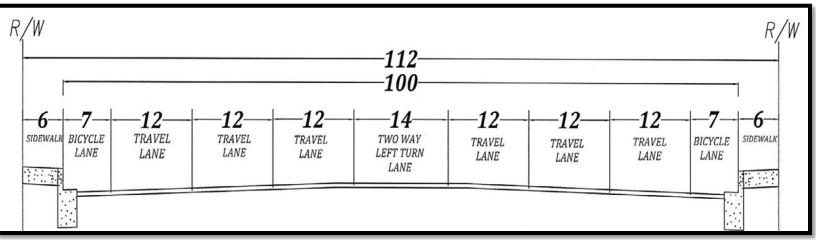
Direction for PCH through Mariners' Mile

- Work to Remove the Remaining On-Street Parking and Construct a Class II On-Street Bike Lanes. Look into possibly relocating Public Street Parking to On-Site Lots.
- 2) Undertake a Land Use Study to Review and Recommend Possible Land Use and Zoning Modification for the Mariners' Mile Business Areas to assist with Property Redevelopment and Revitalization in conjunction with Ultimate Roadway Widening and Improvements.
- 3) Work with Caltrans to use a Modified (reduced) Major Arterial Typical Cross-Section for Right-of-Way and Roadway Design as Shown Below. *(112' rather than 128')*

Direction for PCH through Mariners' Mile



Preferred Cross-Section



Alternative Cross-Section



Overview of the Planning Process

Phase 1: Project Initiation	Phase 2: Existing Conditions Analysis	Phase 3: Master Plan Development	Phase 4: Master Plan Document	Phase 5: Hearings and Adoption
JUNE • Kick-off meeting • Field tour • Data gathering and review	JULY • Review of General Plan, Zoning, Existing Land Use, Urban Form, Transportation, Streetscape, Parking	AUG-SEPT • Vision and Permitted Land Uses, Urban Form and Development Standards, Opportunity Sites, Transportation (bike, pedestrian, parking	OCT • Preparation of Plan document • Planning Commission Review	NOV • Planning Commission and City Council
	💮 Public Workshop	😧 Public Workshop	😧 Public Workshop	





What is the proper spelling of the project area's name?

A. Mariners Mile

- B. Mariners' Mile
- C. Mariner's Mile









What is the proper spelling of the project area's name?

B. Mariners' Mile









What is the length of Coast Highway through Mariners' Mile?

A. 1.5 Miles

B. 2.25 Miles

C. 2.7 Miles









What is the length of Coast Highway through Mariners' Mile?

A. 1.5 Miles







What year was the Duffy boat invented?

A. 1966B. 1968C. 1970









What year was the Duffy boat invented?


B. 1968



Small Group Exercise







 Step 1: What do you see as the opportunities and challenges to revitalizing Mariners' Mile?

 Step 2: What are your dreams for Mariners' Mile?

• Step 3: Share



Conclusion & Next Steps



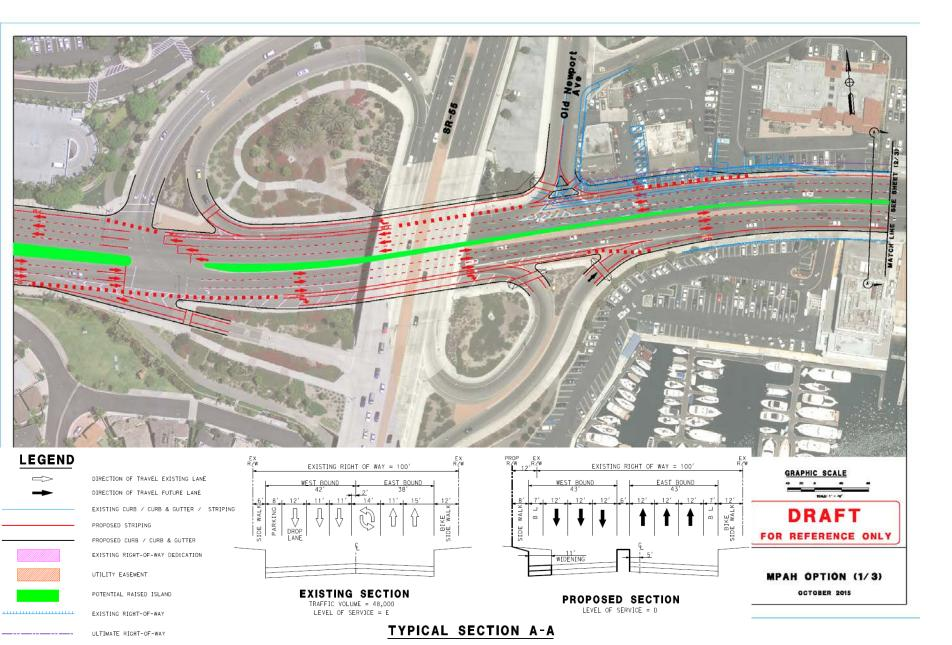




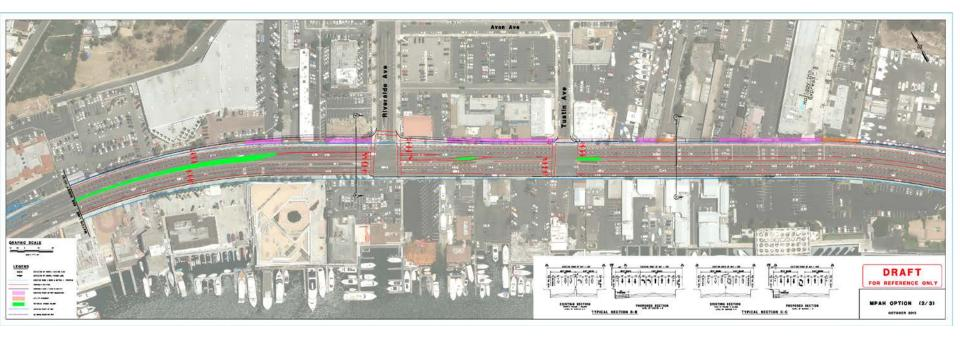
- Stakeholder Interviews
- Public Workshop #2

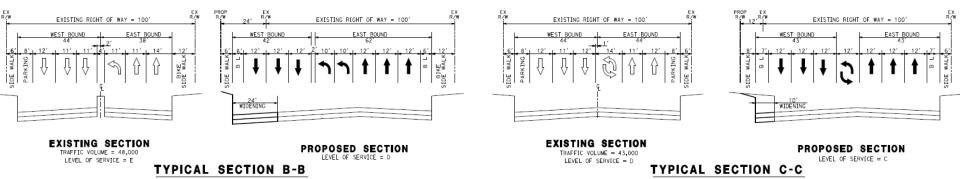
Makana Nova, Associate Planner, AICP (949) 644-3249 mnova@newportbeachca.gov.

Mariners' Mile – "Minimum MPAH" Configuration

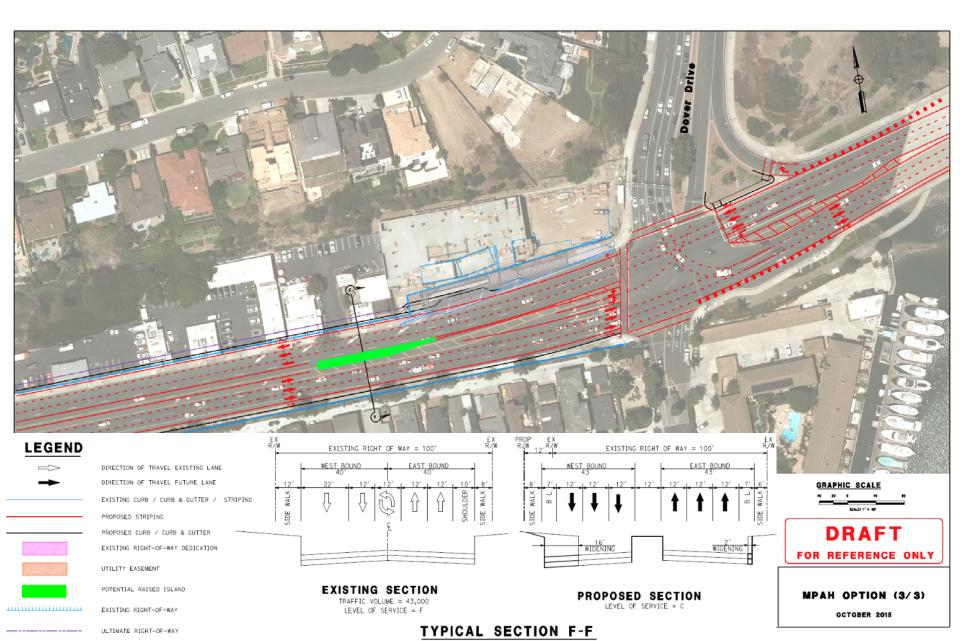


Mariners' Mile – "Minimum MPAH" Configuration

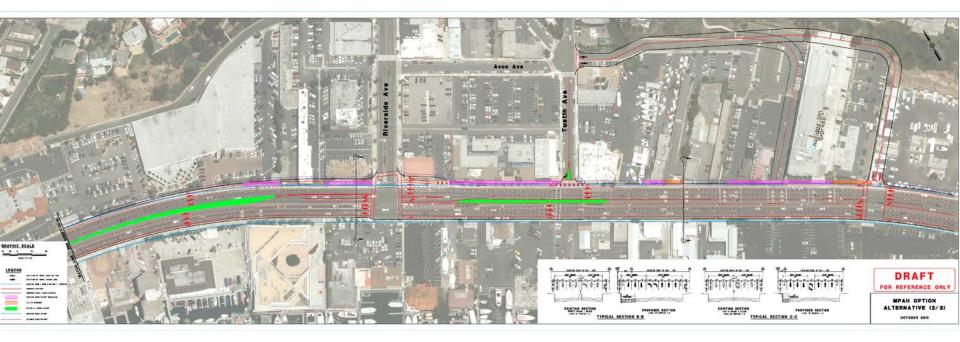


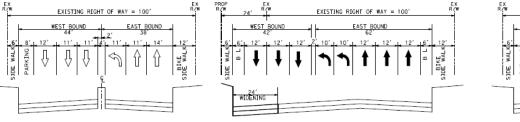


Mariners' Mile – "Minimum MPAH" Configuration



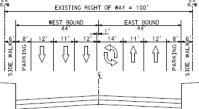
Mariners' Mile – "Minimum MPAH with Alternative" Configuration

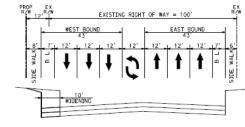




TRAFFIC VOLUME = 48,000 LEVEL OF SERVICE = E

PROPOSED SECTION Level of Service = 0 TYPICAL SECTION B-B





EXISTING SECTION TRAFFIC VOLUME = 43,000 LEVEL OF SERVICE = D

PROPOSED SECTION LEVEL OF SERVICE = C TYPICAL SECTION C-C